Community Park Development Project: A Case Study of Back Bay Water Front Area, Trincomalee

R. Ushanthini^{*a}, M. Sasitharan^b

^aAssistant Lecturer, Department of Geography, University of Jaffna ^bLecturer, Department of Economics and Management, Faculty of Business Studies, Vavuniya Campus of the University of Jaffna, Sri Lanka *usharaja48@gmail.com&stpmathy@gmail.com

Introduction

Parks are perceptible reflection of the quality of life in a community which provide identity for citizens which is the primary factor for the city development. The waterfront parks serve as a favorite gathering spot with markets, parks, tourist boats, and ocean liners and walkway in many areas. Trincomalee Town is recognized as a region that has lot of potential sites and home to the famous temple and other historical monuments. This area closes to the Archeological site, Historical site and Dutch bay beach in Trincomalee. Hence its essential should be preserved, and there is a need to protect the cultural Heritage character of this area and also to maximum utilize the land use in more sensitive way.

Beach along the Trincomalee town, 5.6 Acer land is available which is famous Back Bay and for leisure activities within Trincomalee District. This land is polluted and underutilized in the city limit which is the only available land for open space development. At present many unauthorized buildings were constructed and occupied by fishermen. If this land use pattern continues as it is in future, it will reduce the city image. If we change this area into modern leisure activities, this place will be changed as a central attraction, and favorite marketplace in Trinco area and this site will attract more visitors, tourists, and residents to the fort and surrounding area including the beach belt as environmentally pleasing zone. Therefore, it is necessary to protect this area as a community park with cultural Heritage character to make more sensitive and vicinity of the city. Therefore, this research was conducted in the Trincomalee at Back Bay Water Front with the objectives to assess the present situation of the area. It is to analysis the site suitability with identified factors, to propose strategic project and provide a detail design for a new community park project with comparison of the world sites based on the best practices to change proposed site in a better way.



Figure 01, location of the proposed site

Source: Compiled by Authors, (2018)

The location of the site, Back Bay beachfront is in Manayavali G.N Division in Trincomalee Urban Council area in Eastern Province, Sri Lanka with the cultural Heritage background. This site is covers in North by sea, East by Archaeological site and Heritage site, south by RDA Road and West by Wholesale Fish Market. Proposed Site is shown in Figure: 01

Literature Review

The findings of a significant literature review are mentioned relating to parks and its benefits to a city. The review considers material from sources that include peerreviewed literature, library, and internet. Urban green spaces supply to cities with ecosystem services ranging from maintenance of biodiversity to the regulation of urban climate. Comparing with rural areas, differences in solar input, rainfall pattern and temperature are usual in urban areas. Solar radiation, air temperature, wind speed, and relative humidity vary significantly due to the built environment in cities (Heidt, Neef, pp7 -16). Green spaces that feature good connectivity and act as "wildlife corridors" or function as "urban forests," can maintain viable populations of species that would otherwise disappear from built environments (Byrne, Sipe, pp.96-98). Community parks can reduce air pollutants directly when dust and smoke particles are trapped by vegetation. Research has shown that in average, 85% of air pollution in a park can be filtered (Bolund, Sven, 147-155). Urban green parks serve as places of identity, memory, and belonging, enrich human life with meaning and emotions which is a critical component of sustainability. (Mathivathany.V, Sasitharan.P pp.69)

There are some researchers have been done by researchers related Economic Benefits of urban greeneries like Energy Savings, water management, and Property Value. Plants improve air circulation, provide shade, and they provides a cooling effect and help to lower air temperatures. A park of 1.2 km by 1.0 km can produce an air temperature between the park and the surrounding city that is detectable up to 4 km away (Heidt, Neef, pp7 -16). Community parks have been viewed as an essential part of community development rather than just as settings for recreation and leisure. Community parks have been suggested to facilitate social cohesion by creating space for social interactions (Coley, Van Herzele, Wiedemann, pp.1-31). A study conducted in Helsinki, Finland, indicated that nearly all (97%) city residents participate in some outdoor recreation during the year. Urban green spaces serve as a handy resource for relaxation; provide emotional warmth (Heidt, Neef, pp7 -16). Urban parks can play an essential role in attracting tourists to urban areas, e.g., by enhancing the attractiveness of cities and as harmonize to other urban attractions (Majumdar, pp. 343–345).

As per discussed above, there are many literatures on how to design the community parks and how places are used as a place to improve the beachfront community park, but decidedly less research works are on in Eastern Province. Especially, quite some studies carried out in related eco-tourism and parks. There are no researches about Community parks analysis in Trincomalee. This is the Knowledge gap of this research.

Methodology

To achieve above objectives primary and secondary data were collected from variety of sources. Socioeconomic data, tourism potentials data were collected through field observation, structured interview, Questionnaire survey, and discussion with the officers of Urban development authority, District secretariat and people who residing in the surrounding areas, tourists, commuters and report of Metro Trinco Development plan. The collected data were analyzed using primary descriptive statistical analysis. Nonprobability sampling method (120 samples) was used, and SWOT analysis, Site Suitability analysis, Stakeholder perception analysis, and Highest and best use analysis were used for the result. Stakeholder perception analysis.-Demand Survey was conducted with Local public, Commuters, Vendors, Tourist, and Pedestrians.

Results and Discussions

Present situation of the study area has different land use pattern like commercial use, residential, recreational use, economic use, and environmental use. Part of the site is occupied by fishermen who settle during the war period for security reasons because army camp is located in the fort area and unauthorized building were constructed.



Source- Captures by Authors using Google image

The unauthorized housing is the relocatable aspect in the proposed area. There are 120 families should be relocated to other places which are 15 Semi-Permanent Shelter and 105 Temporary Shelter. After Tsunami, new building were constructed and relocated these people at 7 km away from the site. However, they were captured this particular location again because of their employment while they have enough and suitable location for fishing activities.

Legal permissibility and real possibility were conducted using Highest and best use analysis of Community Park. The Highest and best use analysis is shown in table 01.

SWOT analysis for Community Park at Back Bay Water Front area is indicating the strengths, opportunities, weaknesses, and threats for the proposed area.

Legal permissibility	Physical possibility
 Permissible uses under Metro-TrincomaleeDev.Plan one of the permitted use is under Sports & Recreational zone. 400 yard was declared as the buffer zone. Public Outdoor Recreation Space (PORS) Availability of Open space = 22 He 	 In authors view, it has infrastructure availability with water supply, electricity, and problems of having improper drainage system. This site has not any vulnerability of inundation due to the unavailability of water body in surrounding.
Public Outdoor Recreation Space (PORS) =1.4ha /1000*54,000 =75.6 - 22 ha Need open space = 53.6 ha	High integration of the Koneswarakovil road give access to the site and proposed multi-model transport center also give connectivity to other area while upcoming bus terminal and loop connection.

		~ . ~ .
Table:01, Highest and	i best use analysis	Community Park

Socially acceptable	Environment-friendly	Maximally productive
Community recreation improves human condition Provides Recreational	Maintenance of natural ecosystems and site production.	Revenue in 1st year= Rs 1,080,000
Experiences Promotes health and wellness Increases cultural unity	Parks provide vital green space	Recovery period= 4 years & 6 Month.

Source: Urban Development Authority, Trincomalee, 2018 & Field Visits

Strengths	Weaknesses
\checkmark - The proposed site is located very	✓ Underutilized land
close to the Trincomalee Town	n use
transportation hub	\checkmark Encouragement by
✓ Infrastructure availability with wate	r the unauthorized
supply, electricity	squatters
✓ Proposed ongoing projects	✓ Weak tourist
✓ Local, Regional and Nationa	1 infrastructure with
Linkages	critical touristic
✓ Compatibles surrounding land uses -	- opportunities
Market, Hotels, and Bus Stand Park	s
and playground, integration o	f
resident and commercial.	
\checkmark This area located next to the very	/
famous for Fredric and Dutch bay	/
beach	
✓ Land belongs to state	
Opportunities	Threats
 ✓ - Enhancing the Historical Core and 	
the relation with the fort will keep	
character of the area	area
 Proposed site coming under the Sport 	
and Recreational zone according to	-
the metro-Trincomalee Developmen	-
Plan (Gazette notification No:1534/8	-
$\checkmark \text{More tourism attractions for Sea and} $	5
heritage sites of Trincomalee	local government
✓ linkages other tourist areas	bodies
 Development organizations' interes 	t \checkmark lack of powers of the
	11
to develop the tourism sectors	local government bodies

Table:02, SWOT Analysis of proposed site

Stakeholder Perception survey for the future development project provides the community park project at the proposed place which is 78% demand while 32% demand shows for Tourism Information Centre. Fisheries center and other

development show in respectively 7% and 3% demand. The detail of this Stakeholder Perception shows in figure 03.

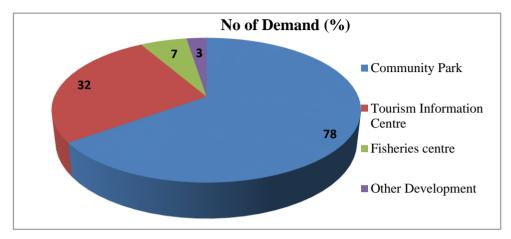


Figure: 03, Stakeholder Perception for the future development project *Source: Questionnaire survey, 2018*



Figure 04- Proposed land use characters of the area *Source: Prepared by authors using Google Image, 2018*

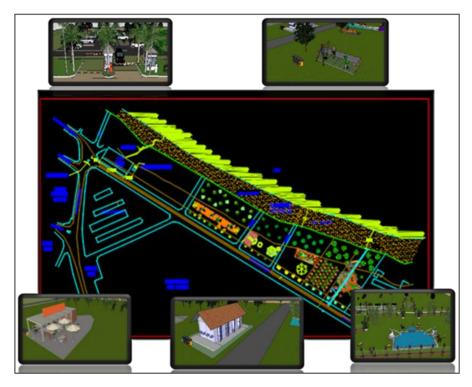


Figure 05- Proposed Detail Design of the selected area Source- Prepared by authors using Auto Cad, 2018



Figure:06, Community Park Project Source- Prepared by authors using Auto Cad, 2018



Figure:07, Open Restaurant with Public Toilet Facilities



Figure: 08, Sitting area project with Greeneries and Children Playing Equipments



Figure:-09, Deer Park Project at proposed location

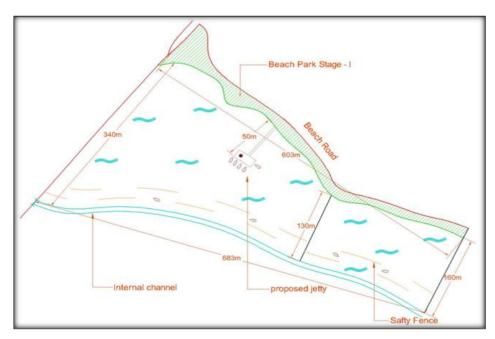


Figure:10, Proposed Paddle Board Service Area

Conclusion and Recommendations

The finding of this research reveals that unavailability of recreational park within existing boundary which is derived with limitations of less community interaction and attraction of the people. The location of the site is very much close with cultural heritage and tourism potential site. So, upcoming proposed development projects can attract lot of people to this site. Tourist and other community people should need recreational place for their relaxing environment. The location of the site is adjoining the beach area possible to attract the people by recreational activity. Site is a calm and quiet environment rather than the heavy traffic flow at the present, and this site is located proximal to Trincomalee town center. The area will be urbanized by these upcoming projects. At the middle of the busiest environment, people will preferred to have some relaxing and quite greenery environment. The environment side also this surrounding area has rich biological species and native animals. Through this proposal can preserve valuable assets at this area. The developing place by upcoming projects as the community recreational park will give unique identity to that place. Park facilities should be provided by the respective authorities to control incompatible uses and encroachments around the beach. Some works such as sound system, car parking, lighting, footpath, tree planting, turfing, waste collection system, common public place, food, and beverage retail and shops and open gym are needs to be carried out in order to complete the balance work of development of Community Park to change the attractive, functional leisure place. As a result and in consideration, the local population should be given the opportunity to have alternative sources of income. Nationwide, eco-tourism and its related services are one of the most important alternative sources of income and employment opportunities for people living near this proposed park.

Reference

Bolund, Sven, (2010). "Urban greening to cool towns and cities: A systematic review of the empirical evidence." Landscape and Urban Planning 97, pp.147-155.

Byrne J, Sipe N. (2010). "Green and open space planning for urban consolidation – A review of the literature and best practice," Urban Research Program, ISBN 978-1-921291, pp.96-98.

Coley, Van Herzele, Wiedemann, (2001). "The impact of parks on property values: a review of the empirical evidence." Journal of Leisure Research 33(1), pp.1-31.

Heidt, Neef, (2009). "Integrated Management of Urban Green Space: The Case in Guangzhou China," 45th ISOCARP Congress, pp7 -16.

Mathivathany.V, Sasitharan.P, (2016), "The Role of Urban Parks in the Sustainability the Jaffna Town as a City," 2nd International Conference of the Faculty of Humanities and Social Sciences, University of Ruhuna, pp 69.

Majumdar.C,(2004). "Preservation of indigenous vegetation in urban areas, an introduction." Landscape. Urban Planning, 68, pp. 343–345.

Mathivathany.V, (2016), "A Systematic Review of the Urban Green Spaces for the City Sustainability and Attractiveness: A case study of Jaffna City in Northern Province of Sri Lanka," 3rd International Conference on Contemporary Management Studies and Commerce, University of Jaffna, pp 961-976.

Divisional Secretariat Division, (2017), "Statistical information", "Resource Profile", Trincomalee District

Metro Trinco Development Plan-2012, Urban Development Authority, Trincomalee.